### **CRITERION-IV**

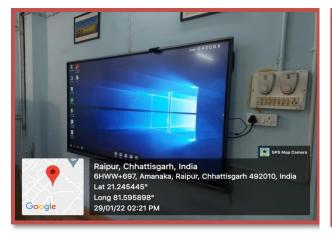
# EVIDENCE(S), AS PER SOP

METRIC No. 4.3.1	Number of classrooms and seminar halls with ICT facilities.
------------------	---

• Geo-tagged photographs of classrooms and seminar halls with ICT facilities

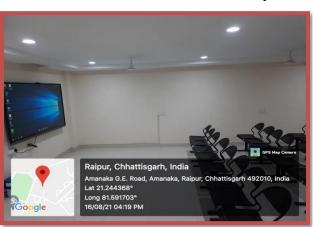
#### 4.3.1 Number of classrooms and seminar halls with ICT facilities -

## (A) Classrooms with ICT facilities





1. SoS in Ancient Indian History



2. SoS in Anthropology



3. SoS in Biotechnology



4. SoS in Chemistry



5. SoS in Comparative religion and Philosophy

6. SoS in Computer Science



Pt. Ravi nkar hukla Undersity

Raipur, Chhattisgarh, India 6HXW+FF9, Amanaka, Raipur, Chhattisgarh 492010, India Lat 21.24876°

Long 81.596291°
17/02/22 12:32 PM

7. SoS in Economics



8. SoS in Electronics and Photonics



9. SoS in Environmental Science



10. SoS in Geography



11. SoS in Geology and WRM

12. SoS in History



13. SoS in Law



14. SoS in Library and Information Science



15. SoS in Life Science



16. SoS in Literature and Languages



17. Institute of Management



18. SoS in Mathematics



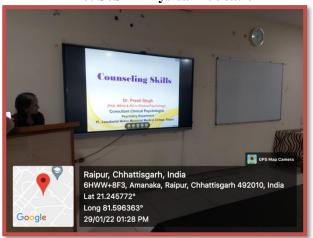
19. University Institute of Pharmacy



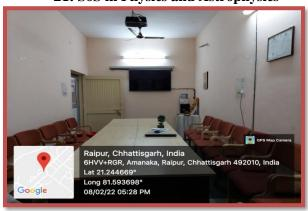
20. SoS in Physical Education



21. SoS in Physics and Astrophysics



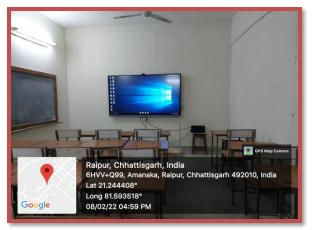
22. SoS in Psychology



23. SoS in Regional Studies and Research



24. SoS in Sociology & Social Work



25. SoS in Statistics



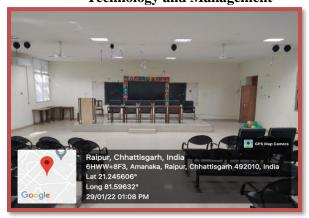
26. Institute of Teachers Education



27. Institute of Renewable Energy Technology and Management



28. Centre for Basic Science



29. Centre for Women Studies



**Human Resources Development Centre** 

#### (B) Seminar Hall with ICT facilities



1. SoS in Ancient Indian History



2. SoS in Anthropology



3. SoS in Biotechnology



4. SoS in Chemistry



5. SoS in Comparative religion and Philosophy



6. SoS in Computer Science






7. SoS in Economics



8. SoS in Electronics



9. SoS in Environmental Science





11. SoS in Geology and WRM

12. SoS in History



Raipur, Chhattisgarh, India 6hvw-9r7, Amanaka, Raipur, Chhattisgarh 492010, India Lat 21.243867\* Long 31.597464\* 24/10/24 10:50 AM GMT +05:30

13. SoS in Law



14. SoS in Library and Information Science



15. SoS in Life Science



16. SoS in Literature and Languages



17. Institute of Management

18. SoS in Mathematics



Raipur, Chhattisgarh, India 6HVQ+9MW, Amanaka, Raipur, Chhattisgarh 492010, India Lat 21.243485° Long 81.589346° 22/01/22 02:20 PM

19. University Institute of Pharmacy



20. SoS in Physical Education



21. SoS in Physics and Astrophysics

Lat 21.247943°

Long 81.595462° 17/02/22 12:48 PM



22. SoS in Psychology



23. SoS in Regional Studies and Research

24. SoS in Sociology & Social Work



hattisgarh, India
Amanaka, Raipur, Chhattisgarh 492010, India
182°
18472°
18504 PM

25. SoS in Statistics

Raipur, CT, India
Aamada, Rapur, 492001, CT, India
Ltt 21.248255', Long 81 503729'
09/08/2021

Raipur, Chhattisgarh, India
6HVV+JMJ, Amanaka, Raipur, Chhattisgarh 492010, India
Lat 21.243991°
Long 81.594154°
15/02/22 02:24 PM

26. Institute of Teachers Education

**27.** Institute of Renewable Energy Technology and Management

28. Centre for Basic Science



29. Centre for Women Studies



**30. Human Resources Development Centre**